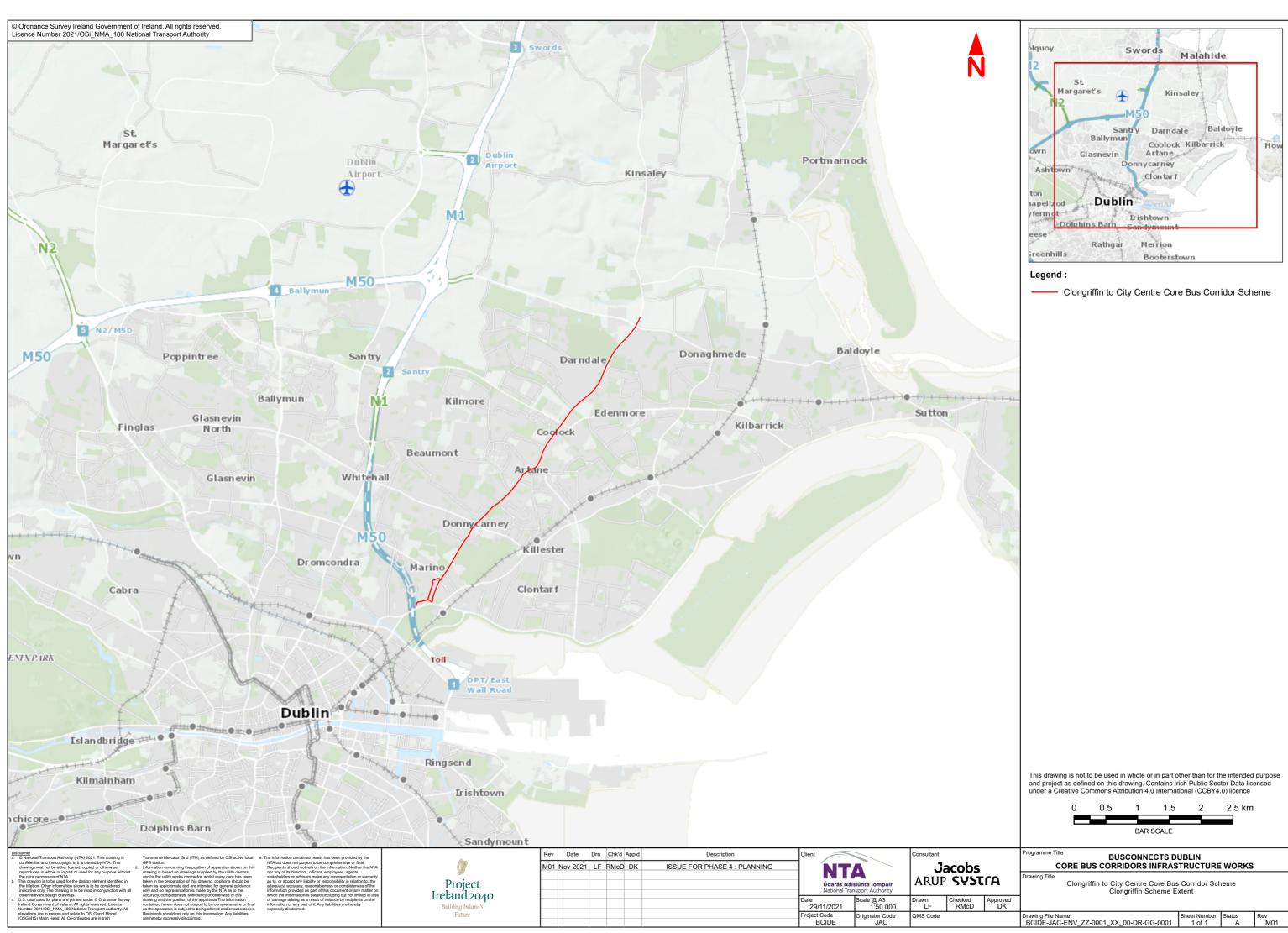
Figure 1A Clongriffin Scheme Extent





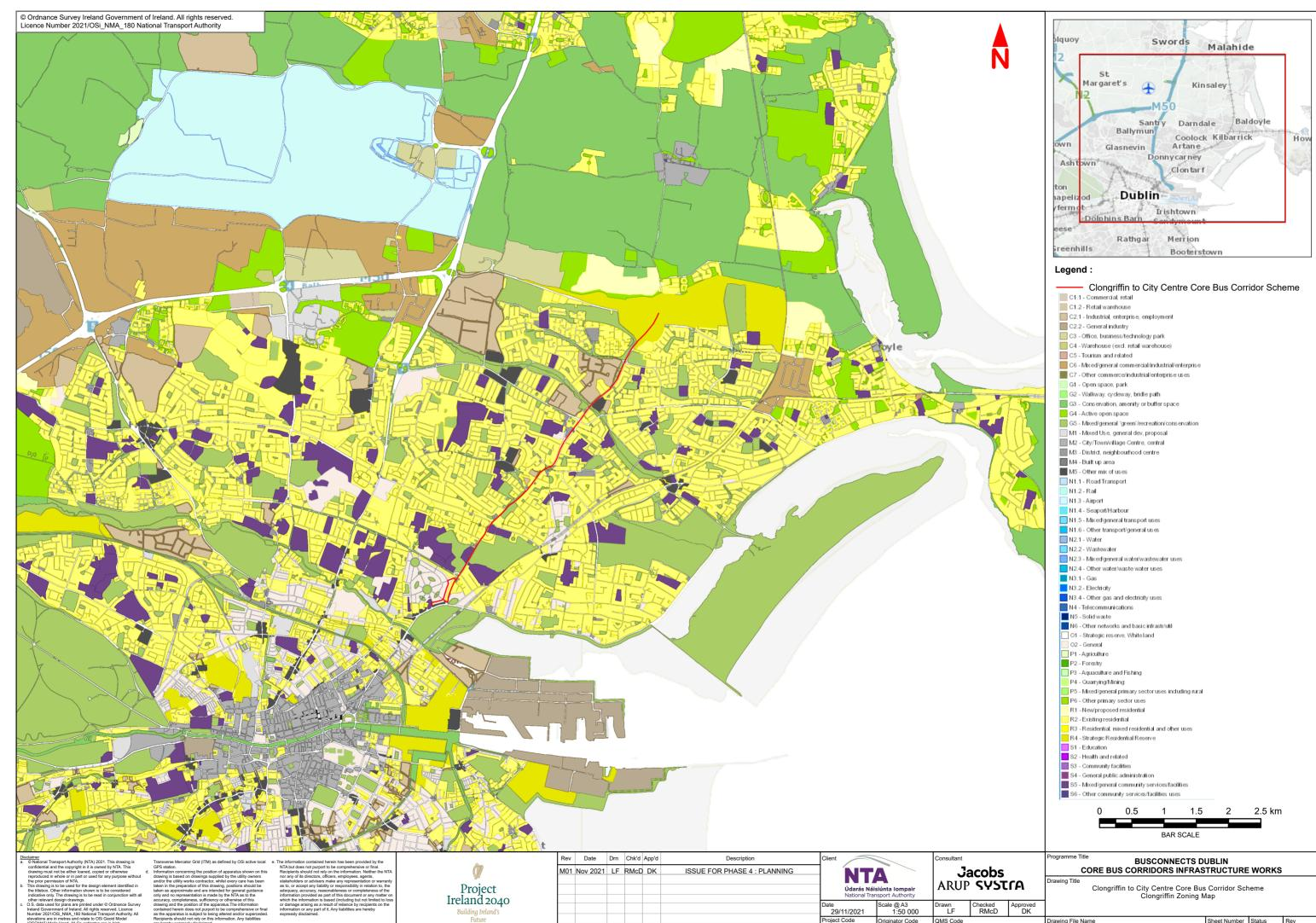
È.				
C	٢	ſ	J	

Clongriffin to City Centre Core Bus Corridor Scheme Clongriffin Scheme Extent
olongililli ooliolillo Exterit

Drawing File Name	Sheet Number	Status	Rev
BCIDE-JAC-ENV_ZZ-0001_XX_00-DR-GG-0001	1 of 1	A	M01

Figure 1B Zoning Map





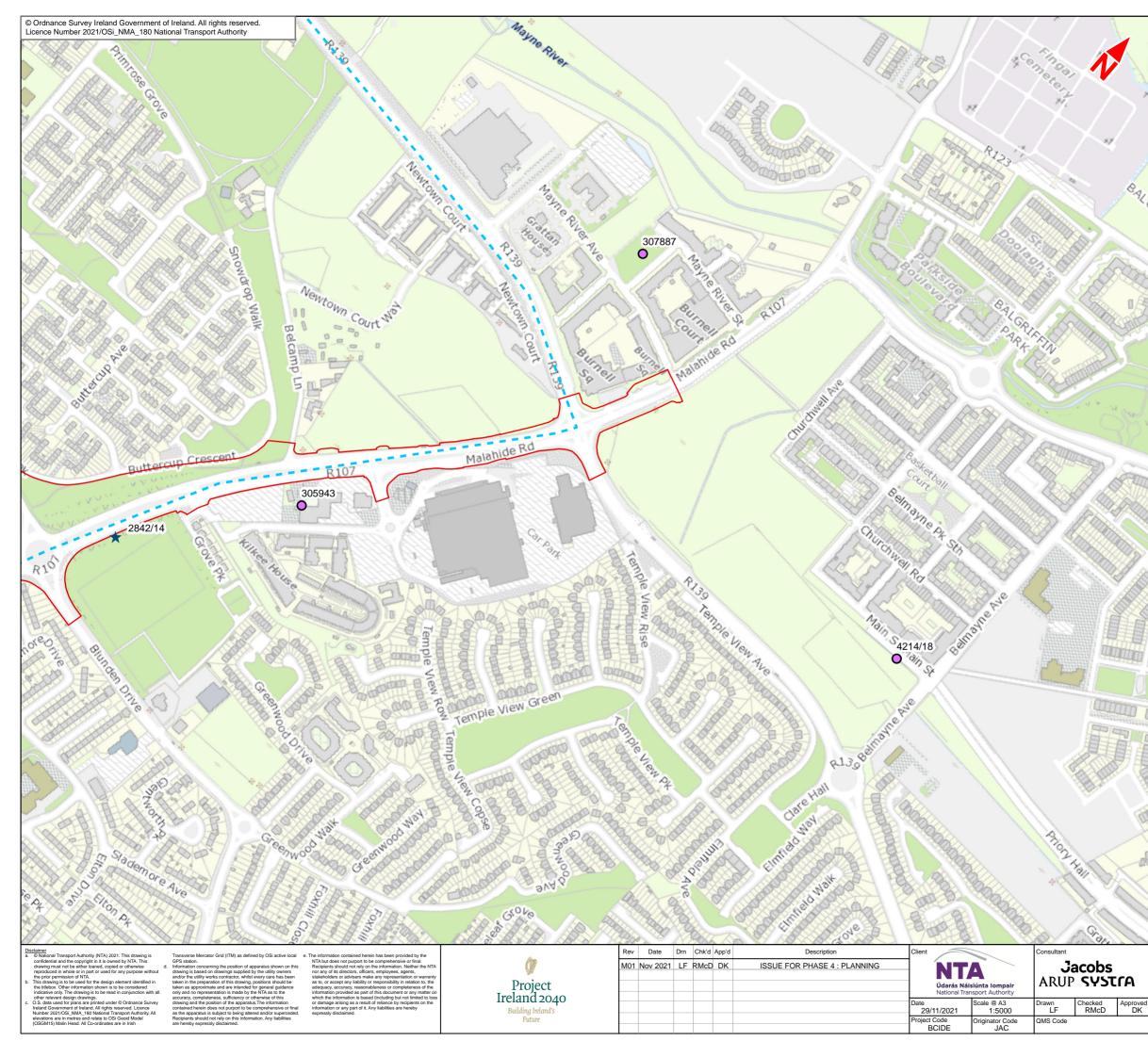
Drawing File Name	Sheet Number	Status	Rev
BCIDE-JAC-ENV_ZZ-0001_XX_00-DR-GG-0002	1 of 1	A	M01

Driginator Code JAC

ect Code BCIDE

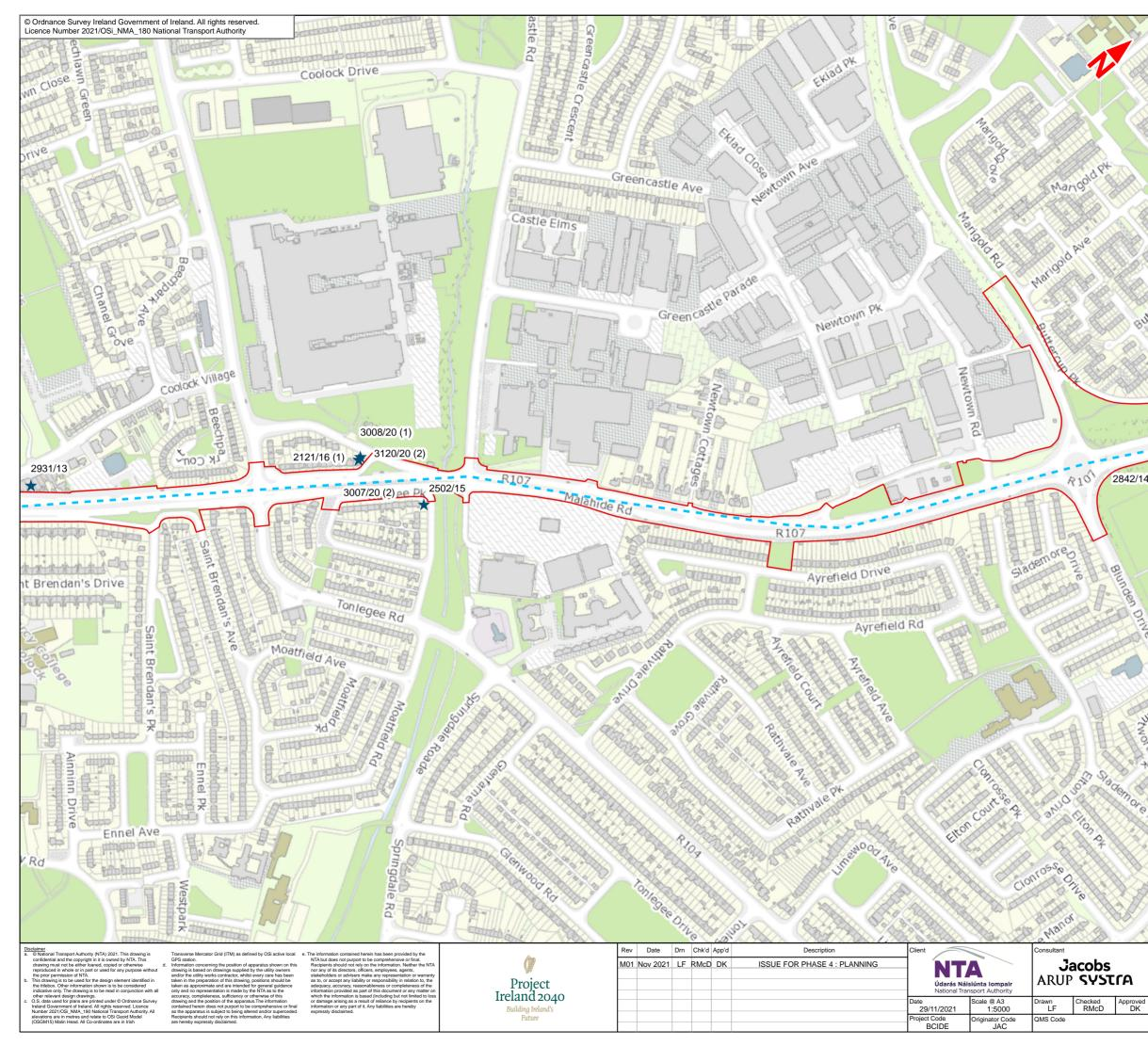
Figures 1C-1G Relevant Planning Applications





	mun N1 Kilmore 2 Coolock Kilbar				
1	Beaumont				
1					
BALGA	Donnycathey 4 Killester				
	Dromcondra Clon tarf				
	MED				
2000	Toll DPT/East				
E A	Legend				
Alt	Clongriffin to City Centre Core Bus Corridor Scheme				
Contraction of the second	Aviation Fuel Pipeline				
\rightarrow	Relevant Planning Application				
h	 Applications of note 				
a.					
P."					
SAAAA					
HB)					
1.4					
围					
田日					
III m					
TILLIPPITI					
7辰					
Ð					
att					
0					
-					
- and	This drawing is not to be used in whole or in part other than for the intended purpose and project as defined on this drawing. Contains Irish Public Sector Data licensed under a Creative Commons Attribution 4.0 International (CC BY 4.0) license.				
1 h	0 50 100 150 200 250 m				
J	BAR SCALE				
19	Programme Title BUSCONNECTS DUBLIN	-			
0	CORE BUS CORRIDORS INFRASTRUCTURE WORKS				
A	Clongriffin to City Centre Core Bus Corridor Scheme Relevant Planning Applications	Clongriffin to City Centre Core Bus Corridor Scheme Relevant Planning Applications			

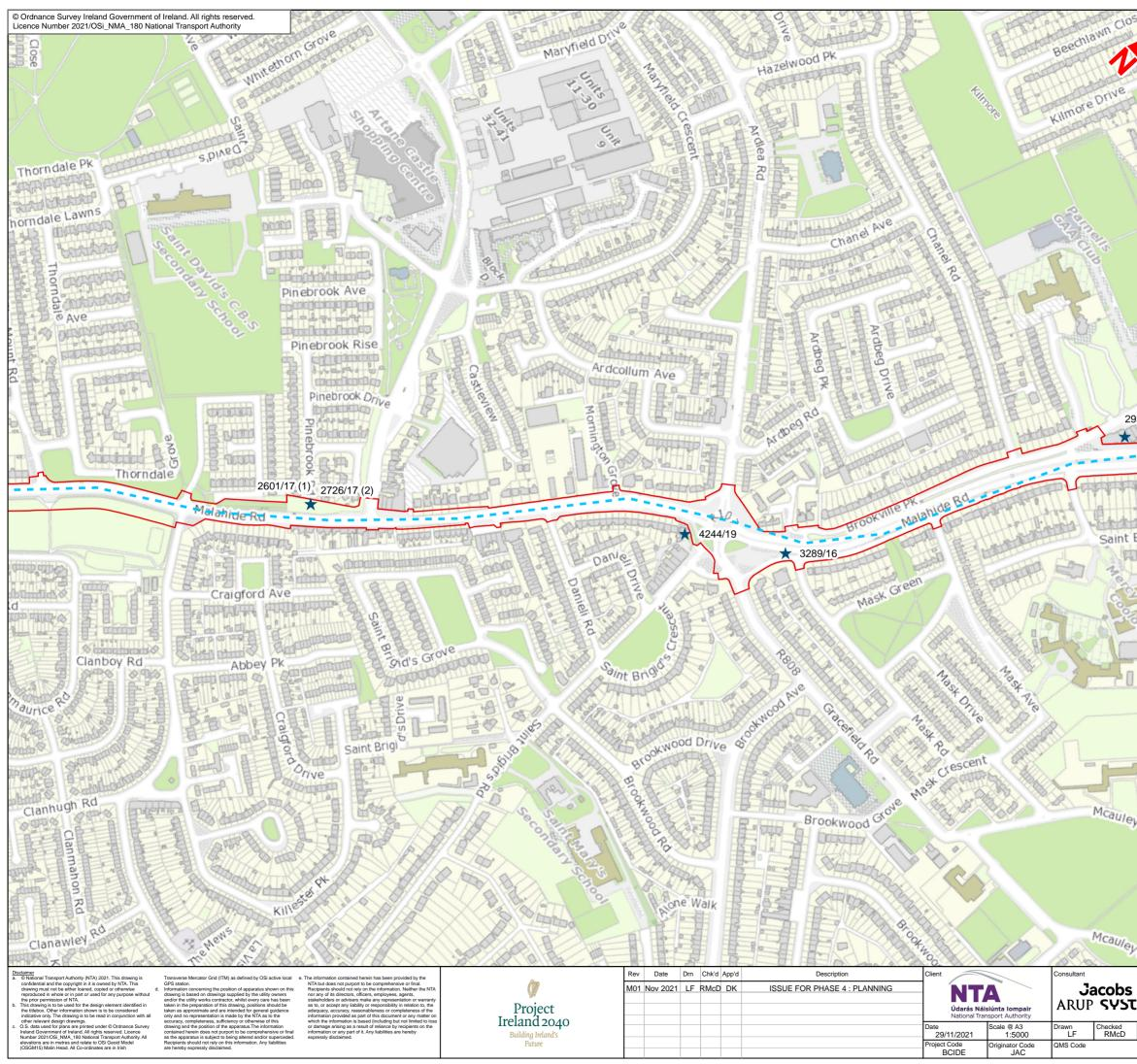
Drawing File Name BCIDE-JAC-ENV_ZZ-0001_XX_00-DR-GG-0101 1 of 5 A M01



	Santry Darmonke
	mun N1 Kilmore 2 Beaumont Astronomic Kilbar
	Whitehall Argane Donnycather 4 Killester
	Toll DPT/East Wall Read
Butt	Legend Clongriffin to City Centre Core Bus Corridor Scheme Aviation Fuel Pipeline
	★ Relevant Planning Application
342/14	
inden Drive	
Stworth 7	
ROL ST.	
	This drawing is not to be used in whole or in part other than for the intended purpose and project as defined on this drawing. Contains Irish Public Sector Data licensed under a Creative Commons Attribution 4.0 International (CC BY 4.0) license.
A CONTRACT	Pronramma Titla
	BUSCONNECTS DUBLIN CORE BUS CORRIDORS INFRASTRUCTURE WORKS Drawing Title

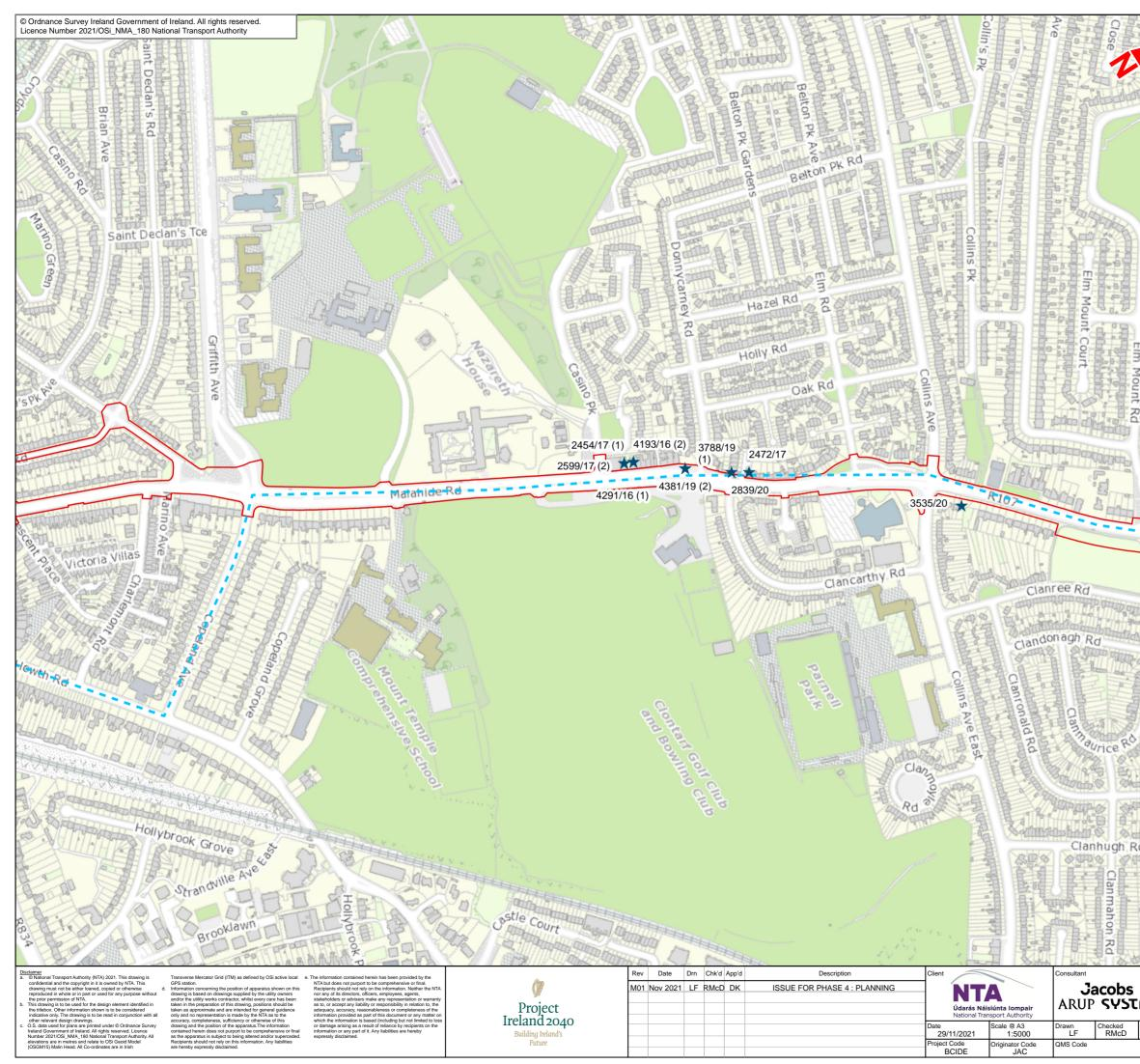
Clongriffin to City Centre Core Bus Corridor Sche
Relevant Planning Applications

	Sheet Number	Status	Rev
BCIDE-JAC-ENV_ZZ-0001_XX_00-DR-GG-0102	2 of 5	A	M01



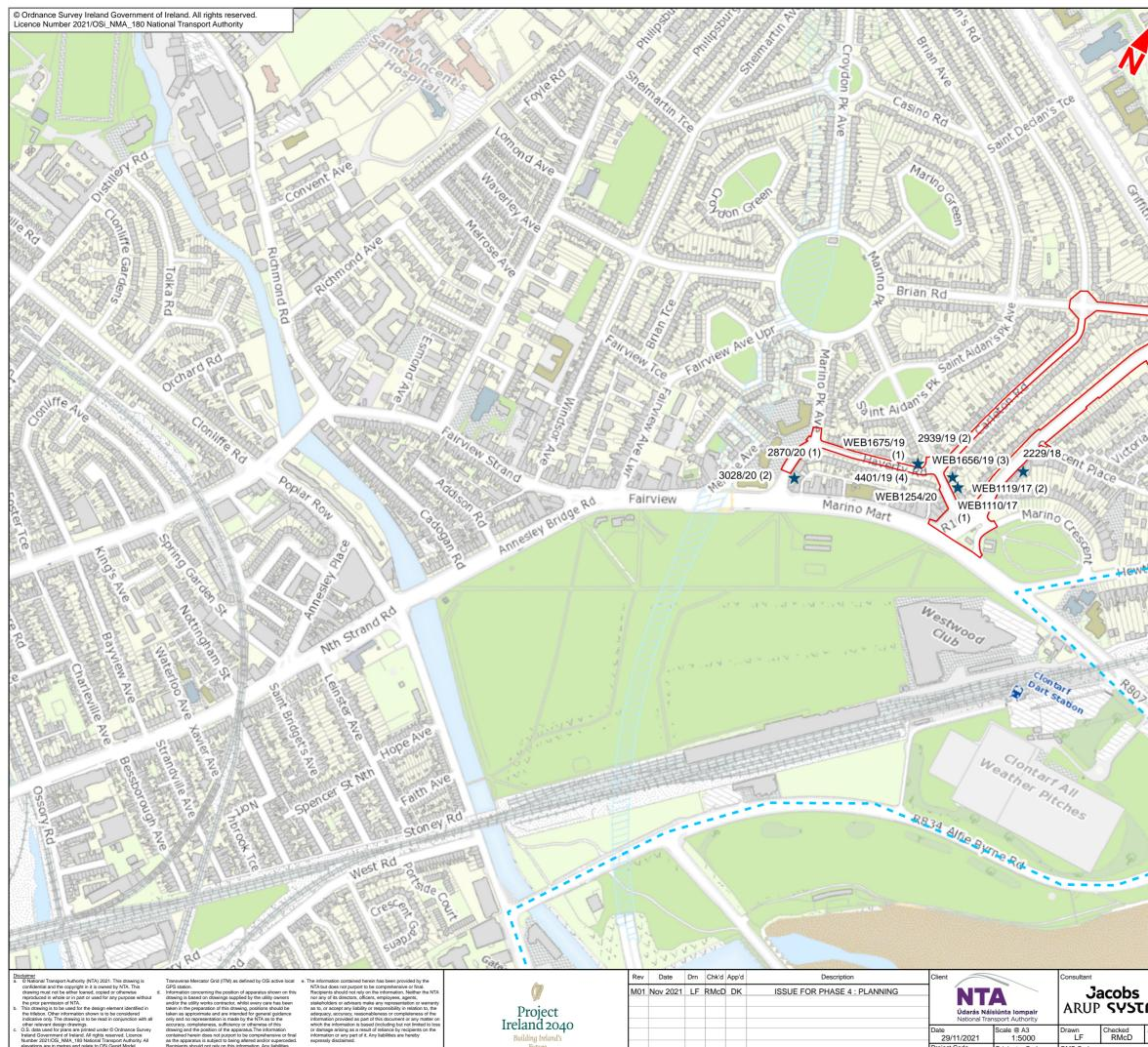
in Green	Ballymun Santry Mun N1 Kilmore Beaumont Artane Vhitehall Donny cather 4 Kill ester Clon tarf Clon tarf Legend
	Clongriffin to City Centre Core Bus Corridor Scheme
ALL DE LEVEL	 Aviation Fuel Pipeline
	★ Relevant Planning Application
931/13	
00.00.00	
Brendar	
Stiege	
Y Rd	
	This drawing is not to be used in whole or in part other than for the intended purpose and project as defined on this drawing. Contains Irish Public Sector Data licensed under a Creative Commons Attribution 4.0 International (CC BY 4.0) license.
	0 50 100 150 200 250 m
AVO	BAR SCALE
	Programme Title BUSCONNECTS DUBLIN
	CORE BUS CORRIDORS INFRASTRUCTURE WORKS Drawing Title
C	Clongriffin to City Centre Core Bus Corridor Scheme Relevant Planning Applications
Approved DK	

Drawing File Name	Sheet Number	Status	Rev
BCIDE-JAC-ENV_ZZ-0001_XX_00-DR-GG-0103	3 of 5	A	M01



	Santy Santy Dairn dale Mun N1 Kilmore 2 Beaumont Argane Kilb at Whitehall Donny catty Kilb at Contart Clon tart Clon tart Tot Derry East Clon tart Clongriffin to City Centre Core Bus Corridor Scheme Station Fuel Pipeline Clongriffin to City Centre Core Bus Corridor Scheme Station Fuel Pipeline Relevant Planning Application Station Fuel Pipeline
	This drawing is not to be used in whole or in part other than for the intended purpose and project as defined on this drawing. Contains Irish Public Sector Data licensed under a Creative Commons Attribution 4.0 International (CC BY 4.0) license.
	Programme Title BUSCONNECTS DUBLIN CORE BUS CORRIDORS INFRASTRUCTURE WORKS
.ra	Drawing Title Clongriffin to City Centre Core Bus Corridor Scheme Relevant Planning Applications
Approved	

Drawing File Name	Sheet Number	Status	Rev
BCIDE-JAC-ENV_ZZ-0001_XX_00-DR-GG-0104	4 of 5	A	M01



Building Ireland's Future

annon Chanenon Kd	Image: Santy San
	and project as defined on this drawing. Contains Irish Public Sector Data licensed under a Creative Commons Attribution 4.0 International (CC BY 4.0) license. 0 50 100 150 200 250 m BAR SCALE
	Programme Title BUSCONNECTS DUBLIN
C C	CORE BUS CORRIDORS INFRASTRUCTURE WORKS
Approved	Clongriffin to City Centre Core Bus Corridor Scheme Relevant Planning Applications
DI	1

Drawing File Name	Sheet Number	Status	Rev
BCIDE-JAC-ENV_ZZ-0001_XX_00-DR-GG-0105	5 of 5	A	M01

QMS Code

Driginator Code JAC

ect Code BCIDE